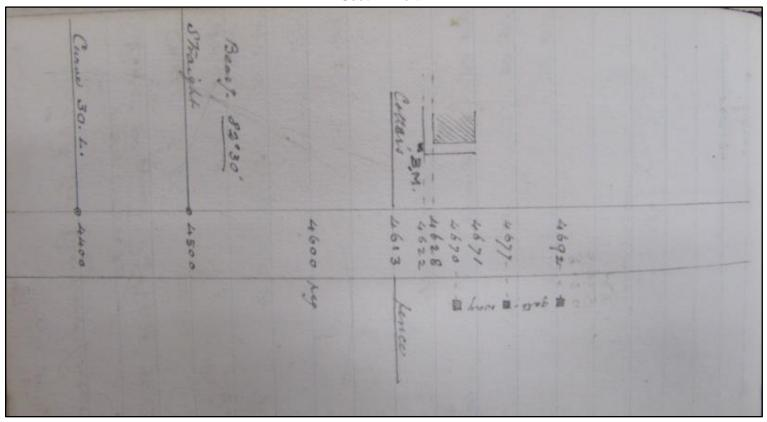
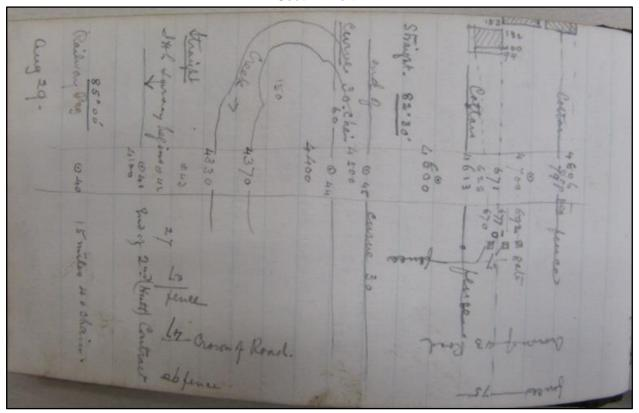
\leftarrow South – North \rightarrow



(Reference Archives NZ Wellington R22395531 AATE W3401 box 2 Surveyor Field Books [10 books] Wellington, Hutt, Masterton Railway JH Loh years 1874 - No 6 Wellington to Masterton Railway Silver Stream to Criterion by J H Lowe Book 6 = images saved IMG_2499.jpg)

Top-west Section? – Cotters fence Bottom–east Section? – Gate way
Comments Perhaps section 82

 \leftarrow South – North \rightarrow



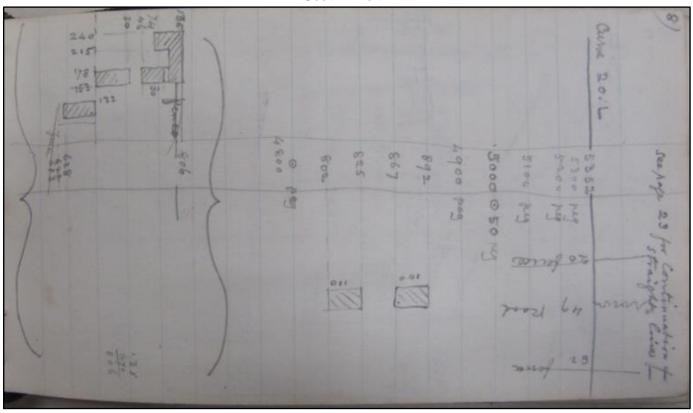
(Reference Archives NZ Wellington R22395531 AATE W3401 box 2 Surveyor Field Books [10 books] Wellington, Hutt, Masterton Railway JH Loh years 1874 - No 6 Wellington to Masterton Railway Silver Stream to Criterion by J H Lowe Book 6 = images saved IMG_2501.jpg)

Top-west Section? – Cotters fence – building – Cotters fence – Creek – Railway peg

Bottom-east Section? - Fence - Crown Road - end of second Hutt contract

Comments This is the beginning of the survey from Silver Stream to Criterion Hotel

 \leftarrow South – North \rightarrow

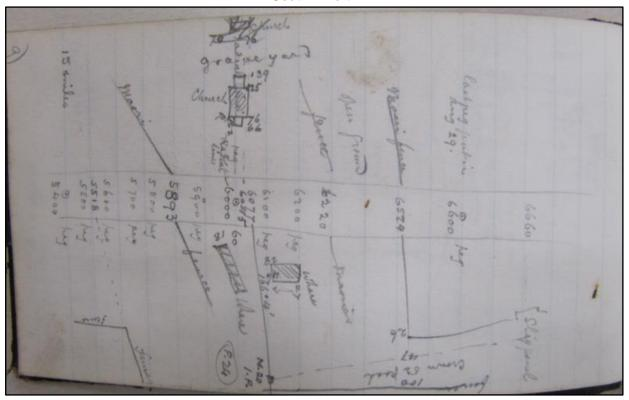


(Reference Archives NZ Wellington R22395531 AATE W3401 box 2 Surveyor Field Books [10 books] Wellington, Hutt, Masterton Railway JH Loh years 1874 - No 6 Wellington to Masterton Railway Silver Stream to Criterion by J H Lowe Book 6 = images saved IMG_2502.jpg)

Top-west Bottom-east Comments Section? – Fence and three buildings (perhaps Cotters farm house and sheds)

Section? - Two buildings

 \leftarrow South – North \rightarrow



(Reference Archives NZ Wellington R22395531 AATE W3401 box 2 Surveyor Field Books [10 books] Wellington, Hutt, Masterton Railway JH Loh years 1874 - No 6 Wellington to Masterton Railway Silver Stream to Criterion by J H Lowe Book 6 = images saved IMG_2503.jpg)

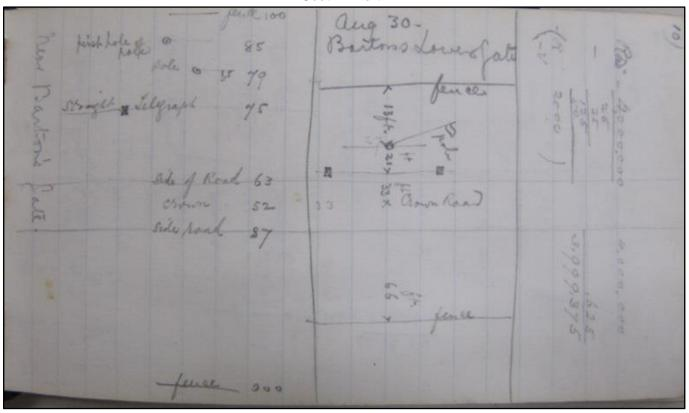
Top-west Section? – Maori fence – Church – Grave Yard – Open Ground - Maori fence

Bottom-east Section? - Maori fence - Whare - Whare - Maoris fence - Crown Road

Comments This is the first record of the Maori urupa (graveyard) behind the Whirinaki Maori Church. The proposed railway line and Crown

road seem to me to be the wrong way around. Further research will have to be done to clarify the reason.

 \leftarrow South – North \rightarrow

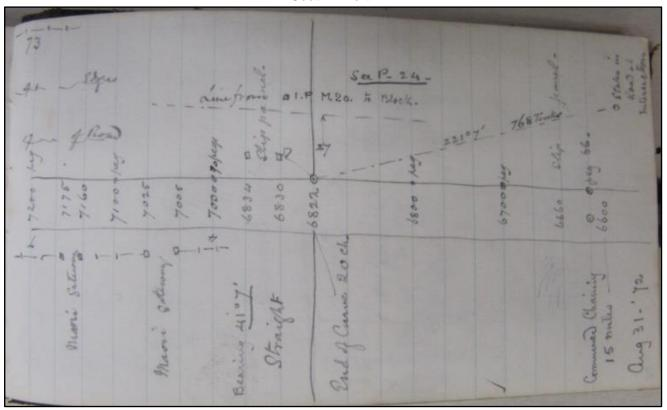


(Reference Archives NZ Wellington R22395531 AATE W3401 box 2 Surveyor Field Books [10 books] Wellington, Hutt, Masterton Railway JH Loh years 1874 - No 6 Wellington to Masterton Railway Silver Stream to Criterion by J H Lowe Book 6 = images saved IMG_2504.jpg)

Top-west Bottom-east Comments Section? – Crown Road near Barton's Gate – Barton's Lower Gate

Section? - Crown Road - Fence

 \leftarrow South – North \rightarrow



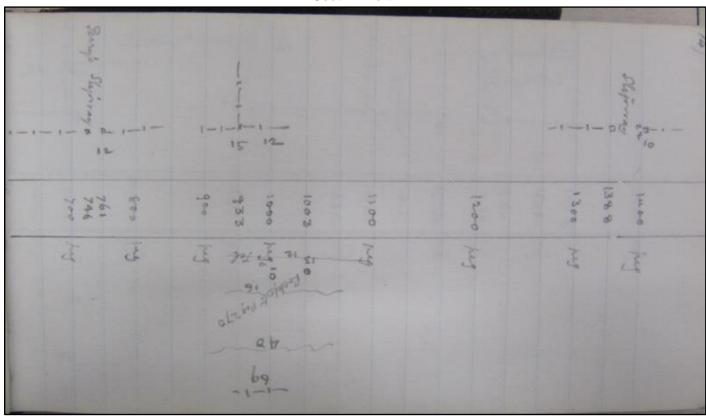
(Reference Archives NZ Wellington R22395531 AATE W3401 box 2 Surveyor Field Books [10 books] Wellington, Hutt, Masterton Railway JH Loh years 1874 - No 6 Wellington to Masterton Railway Silver Stream to Criterion by J H Lowe Book 6 = images saved IMG_2505.jpg)

Top Section? – Edge of Road – Slip line – Slip panel – Stake in road at intersection

Bottom Section? – Maori gateway – Maori gateway – Straight – end of curve

Comments Next image IMG_2506.jpg mentions a Maori slip way but no other details

 \leftarrow South – North \rightarrow




(Reference Archives NZ Wellington R22395531 AATE W3401 box 2 Surveyor Field Books [10 books] Wellington, Hutt, Masterton Railway JH Loh years 1874 - No 6 Wellington to Masterton Railway Silver Stream to Criterion by J H Lowe Book 6 = images saved IMG_2508.jpg)

Top-west Section? – Perry's sliding Bottom–east Section? – Rochfort peg

Comments This is the beginning of Perry's land (Perry Street area)

 \leftarrow South – North \rightarrow




(Reference Archives NZ Wellington R22395531 AATE W3401 box 2 Surveyor Field Books [10 books] Wellington, Hutt, Masterton Railway JH Loh years 1874 - No 6 Wellington to Masterton Railway Silver Stream to Criterion by J H Lowe Book 6 = images saved IMG_2509.jpg)

Top-west Section? – Shed – Stockyard – 2 old houses

Bottom-east Section? -

Comments Next image IMG_2510.jpg reads Barton's begins

 \leftarrow South – North \rightarrow



(Reference Archives NZ Wellington R22395531 AATE W3401 box 2 Surveyor Field Books [10 books] Wellington, Hutt, Masterton Railway JH Loh years 1874 - No 6 Wellington to Masterton Railway Silver Stream to Criterion by J H Lowe Book 6 = images saved IMG_2512.jpg)

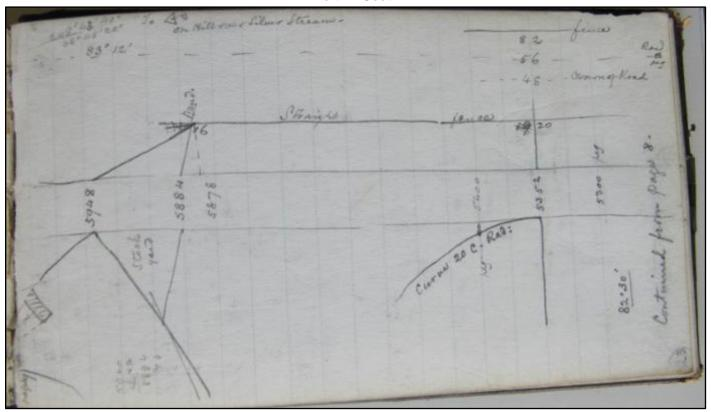
Top-west Section? – Barton's fence

Bottom-east Section? - J Burton [sic] house - Rochfort - John Webb's house - Cross fence - Road

Comments Image before above saved as IMG_2511 reads Ground brought by Government for Road – Metal – this point is 2000 links from old

peg in bush and opposite reads Barton's fence

 \leftarrow North – South \rightarrow



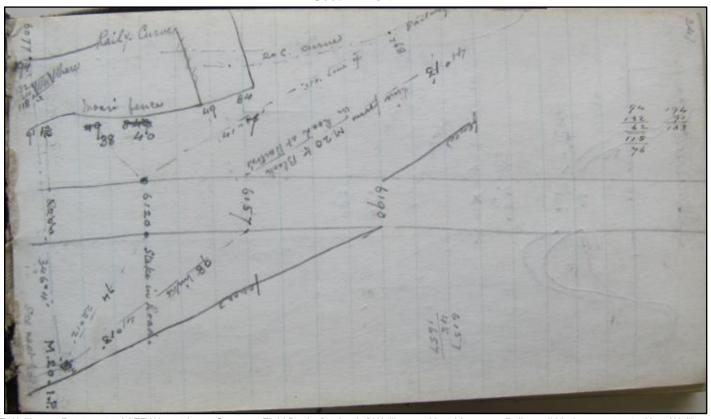
(Reference Archives NZ Wellington R22395531 AATE W3401 box 2 Surveyor Field Books [10 books] Wellington, Hutt, Masterton Railway JH Loh years 1874 - No 6 Wellington to Masterton Railway Silver Stream to Criterion by J H Lowe Book 6 = images saved IMG_2515.jpg)

Top-east Section? – On Hill over Silver Stream – fence – Crown Road

Bottom-west Section? - building -

Comments Images before above saved as IMG_2513.jpg Barton's Fence & following IMG_2514.jpg reads Barton

 \leftarrow South – North \rightarrow



(Reference Archives NZ Wellington R22395531 AATE W3401 box 2 Surveyor Field Books [10 books] Wellington, Hutt, Masterton Railway JH Loh years 1874 - No 6 Wellington to Masterton Railway Silver Stream to Criterion by J H Lowe Book 6 = images saved IMG_2516.jpg)

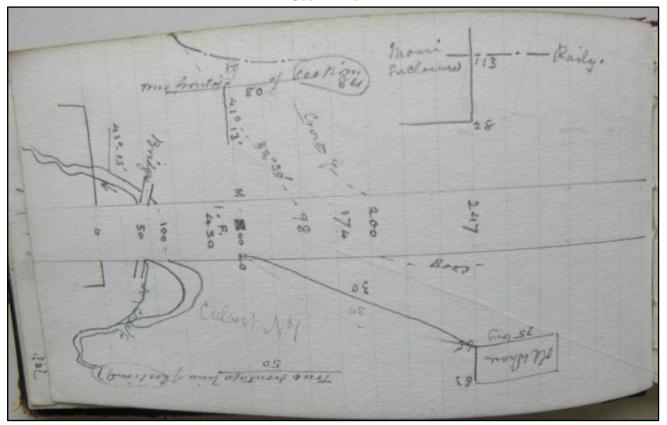
Top-west

Section? - Whare - Maori fence - Railway Curve - Road at Barton's

Bottom-east

Section? - Stake in Road - Fence

 \leftarrow South – North \rightarrow

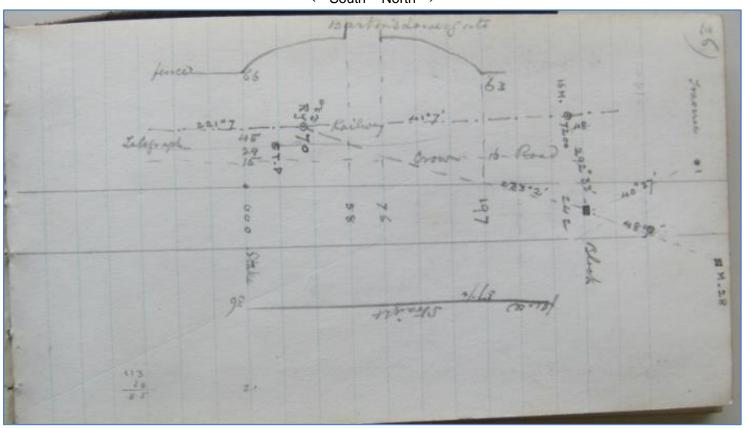


(Reference Archives NZ Wellington R22395531 AATE W3401 box 2 Surveyor Field Books [10 books] Wellington, Hutt, Masterton Railway JH Loh years 1874 - No 6 Wellington to Masterton Railway Silver Stream to Criterion by J H Lowe Book 6 = images saved IMG_2517.jpg)

Top-west Bottom-east Comments Section 84 - Bridge - True frontage of section 84 - Maori enclosure - Railway

Section 97 - Creek - True frontage of section 97 - Old Whare

 \leftarrow South – North \rightarrow



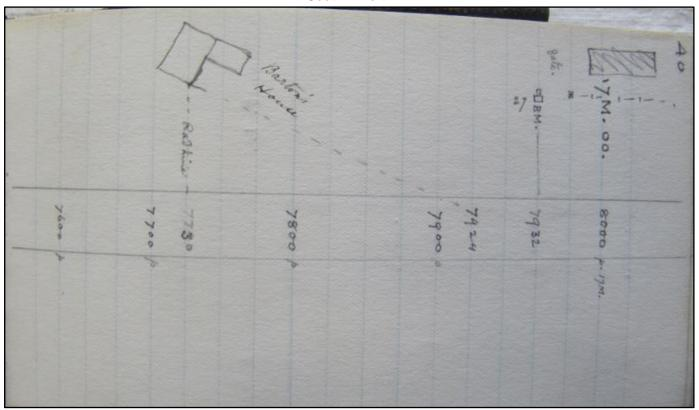
(Reference Archives NZ Wellington R22395531 AATE W3401 box 2 Surveyor Field Books [10 books] Wellington, Hutt, Masterton Railway JH Loh years 1874 - No 6 Wellington to Masterton Railway Silver Stream to Criterion by J H Lowe Book 6 = images saved IMG_2518.jpg)

Top-west Section? – Fenced – Barton's lower gate – Railway – Crown Road

Bottom-east Section? -

Comments Image saved as IMG_2519.jpg is further north of the same image as the above

 \leftarrow South – North \rightarrow



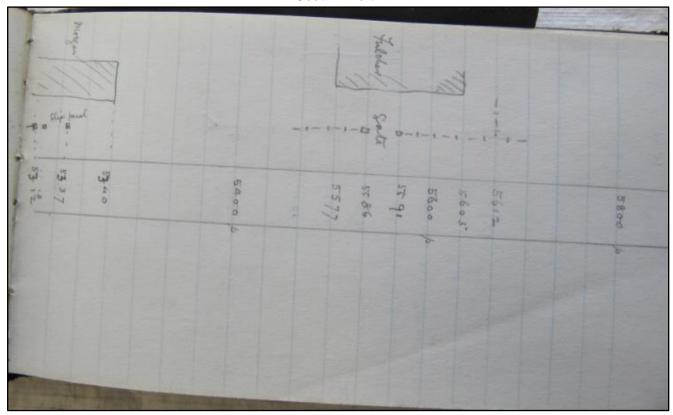
(Reference Archives NZ Wellington R22395531 AATE W3401 box 2 Surveyor Field Books [10 books] Wellington, Hutt, Masterton Railway JH Loh years 1874 - No 6 Wellington to Masterton Railway Silver Stream to Criterion by J H Lowe Book 6 = images saved IMG_2521.jpg)

Top-west Section? – Barton's House – Gate – building unknown

Bottom-east Section? -

Comments Image saved as IMG_2520.jpg is full of measurements with no other details &

 \leftarrow South – North \rightarrow



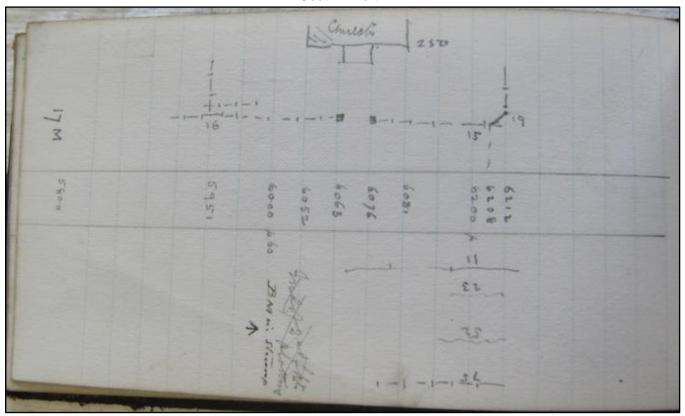
(Reference Archives NZ Wellington R22395531 AATE W3401 box 2 Surveyor Field Books [10 books] Wellington, Hutt, Masterton Railway JH Loh years 1874 - No 6 Wellington to Masterton Railway Silver Stream to Criterion by J H Lowe Book 6 = images saved IMG_2522.jpg)

Top-west Section? – Morgan building – Fulcher - Gate

Bottom-east Section? -

Comments The image saved as IMG_2523.jpg show the end of the Fulcher building

 \leftarrow South – North \rightarrow



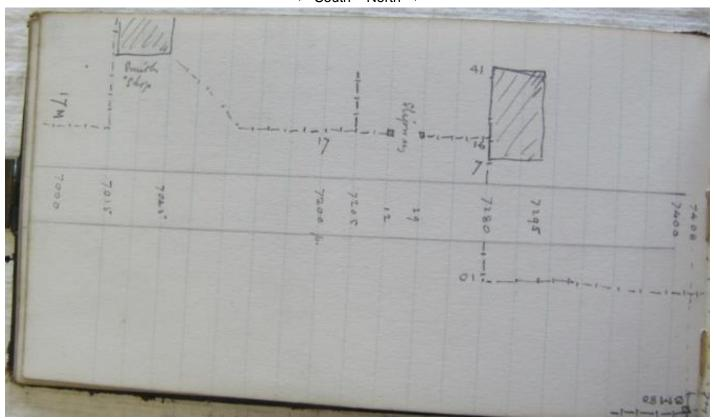
(Reference Archives NZ Wellington R22395531 AATE W3401 box 2 Surveyor Field Books [10 books] Wellington, Hutt, Masterton Railway JH Loh years 1874 - No 6 Wellington to Masterton Railway Silver Stream to Criterion by J H Lowe Book 6 = images saved IMG_2524.jpg)

Top-west Section? – Church (St John's Anglican Church)

Bottom-east Section? -

Comments The following image saved as IMG_2525.jpg reads Minister's [sic] flower bed.

 \leftarrow South – North \rightarrow



(Reference Archives NZ Wellington R22395531 AATE W3401 box 2 Surveyor Field Books [10 books] Wellington, Hutt, Masterton Railway JH Loh years 1874 - No 6 Wellington to Masterton Railway Silver Stream to Criterion by J H Lowe Book 6 = images saved IMG_2526.jpg)


Top-west

Section? - Smith's shop - building unknown

Bottom-east

Section? -

 \leftarrow South – North \rightarrow



(Reference Archives NZ Wellington R22395531 AATE W3401 box 2 Surveyor Field Books [10 books] Wellington, Hutt, Masterton Railway JH Loh years 1874 - No 6 Wellington to Masterton Railway Silver Stream to Criterion by J H Lowe Book 6 = images saved IMG_2527.jpg)

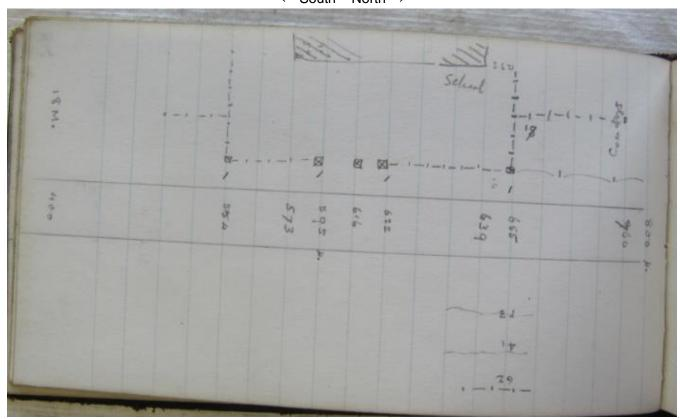
Top-west

Section? - Smithy's Davies - saw mill

Bottom-east

Section? -

 \leftarrow South – North \rightarrow



(Reference Archives NZ Wellington R22395531 AATE W3401 box 2 Surveyor Field Books [10 books] Wellington, Hutt, Masterton Railway JH Loh years 1874 - No 6 Wellington to Masterton Railway Silver Stream to Criterion by J H Lowe Book 6 = images saved IMG_2528.jpg)

Top-west

Section? - School

Bottom-east

Section? -

(Reference Archives NZ Wellington R22395531 AATE W3401 box 2 Surveyor Field Books [10 books] Wellington, Hutt, Masterton Railway JH Loh years 1874 - No 6 Wellington to Masterton Railway Silver Stream to Criterion by J H Lowe Book 6 = images saved IMG_2529.jpg)

Top Section? – Shoemaker – Gate – building unknown

Bottom Section? -

(Reference Archives NZ Wellington R22395531 AATE W3401 box 2 Surveyor Field Books [10 books] Wellington, Hutt, Masterton Railway JH Loh years 1874 - No 6 Wellington to Masterton Railway Silver Stream to Criterion by J H Lowe Book 6 = images saved IMG_2530.jpg)

Top Section? – Barton's Railway Hutt

Bottom Section? -

(Reference Archives NZ Wellington R22395531 AATE W3401 box 2 Surveyor Field Books [10 books] Wellington, Hutt, Masterton Railway JH Loh years 1874 - No 6 Wellington to Masterton Railway Silver Stream to Criterion by J H Lowe Book 6 = images saved IMG_2531.jpg)

Top-west Section? - Kelly Bottom-east Section? -

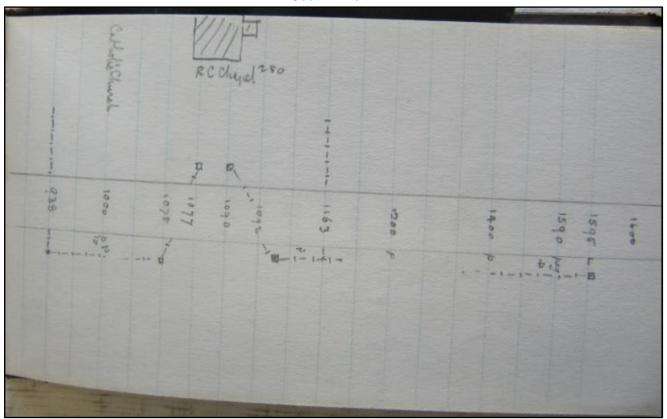
Comments The image saved as IMG_2532.jpg give only survey numbers

(Reference Archives NZ Wellington R22395531 AATE W3401 box 2 Surveyor Field Books [10 books] Wellington, Hutt, Masterton Railway JH Loh years 1874 - No 6 Wellington to Masterton Railway Silver Stream to Criterion by J H Lowe Book 6 = images saved IMG_2533.jpg)

Top Section? – Wilson - Brown - Building

Bottom Section? – Gorse hedge – gate – Gorse hedge Comments Next images saved as IMG_2534.jpg reads Peters

 \leftarrow South – North \rightarrow



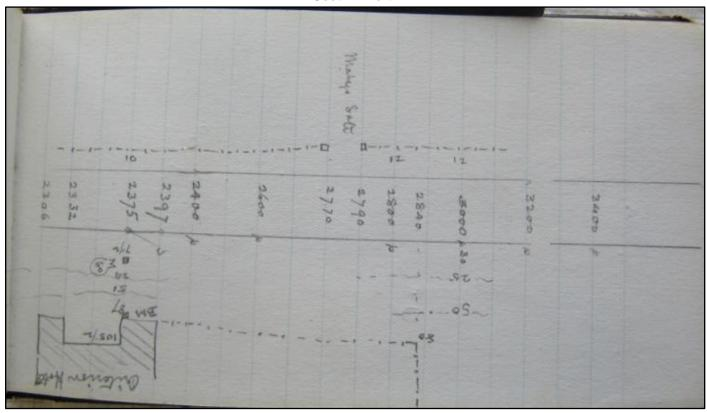
(Reference Archives NZ Wellington R22395531 AATE W3401 box 2 Surveyor Field Books [10 books] Wellington, Hutt, Masterton Railway JH Loh years 1874 - No 6 Wellington to Masterton Railway Silver Stream to Criterion by J H Lowe Book 6 = images saved IMG_2535.jpg)

Top-west Section? – Catholic Church – R C Church

Bottom-east Section? -

Comments the next image saved as IMG_2536.jpg reads gateway Brown & Metal hole

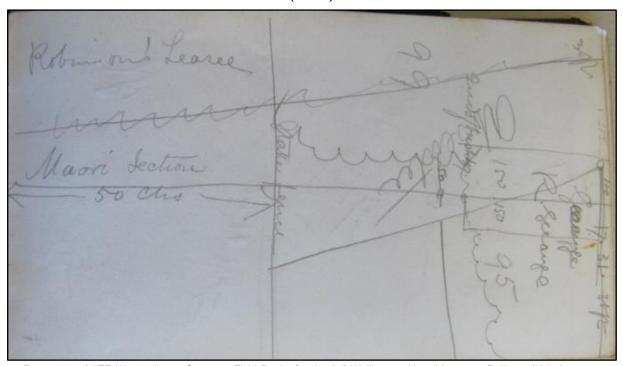
 \leftarrow South – North \rightarrow



(Reference Archives NZ Wellington R22395531 AATE W3401 box 2 Surveyor Field Books [10 books] Wellington, Hutt, Masterton Railway JH Loh years 1874 - No 6 Wellington to Masterton Railway Silver Stream to Criterion by J H Lowe Book 6 = images saved IMG_2538.jpg & IMG_2537.jpg)

Top-west Section? – Criterion Hotel Bottom–east Section? – Mabey gate

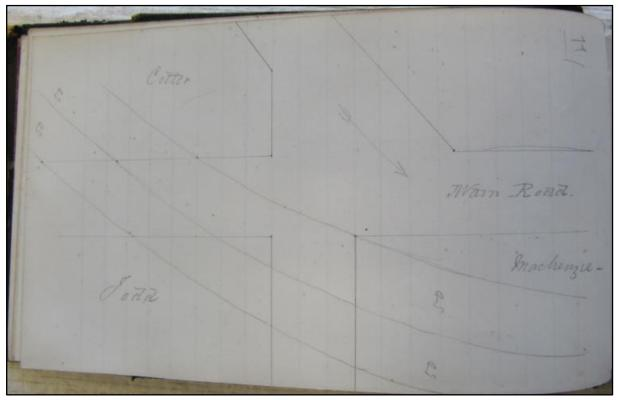
Comments The Criterion Hotel was built by James Brown. The Brown family were the first settlers in the Upper Hutt Township.



(Reference Archives NZ Wellington R22395531 AATE W3401 box 2 Surveyor Field Books [10 books] Wellington, Hutt, Masterton Railway JH Loh years 1874 – Dobson Silver Stream Cross Sections 9m to 12m Book 3 = images saved IMG_2547.jpg)

Comments Image saved as IMG_2541.jpg reads ends of McKirdy contract – Haywards – River & IMG_2542.jpg reads fence on hill near Mabey's hut – Sykes – Smith & IMG_2543.jpg reads fence at end of lagon – Cotters – Fence – Fence near embankment - Mackenzies section part peg Wairarapa & IMG_2544.jpg reads Smith Wairarapa – Fence – Government Reserve 50 acres -& IMG_2545.jpg reads McCullock 5 acres – Roberts 5 acres – Fence – S Copeland – Hutt – fence & IMG_2546.jpg reads Mrs Barton – fence – Absentee section Mrs Hagan squatter (95) – Woods reputed owner & IMG_2547.jpg reads Geange – R Geange (95) end of bush Absentee (99) – Gate fence – Robinson Lessee Maori section & IMG_2548.jpg reads J Bowyer – Boundaries – 100 acres Brown Brandon Gent no known Owner






(Reference Archives NZ Wellington R22395531 AATE W3401 box 2 Surveyor Field Books [10 books] Wellington, Hutt, Masterton Railway JH Loh years 1874 – W & W Railway Mungaroa Contract J Bull Book no number or letter = images saved IMG_2550.jpg)

Comments Cotter – Main Road – Todd – McKenzie & Images saved as IMG_2551.jpg reads McKenzie – Smith & Images saved as IMG_2552.jpg reads Roberts – McCullogh – Government & Images saved as IMG_2553.jpg reads Copeland & Images saved as IMG_2554.jpg reads Mrs Barton – No 2 Line Road (Camp Road) – 95 Absentee – Geange & Images saved as IMG_2555.jpg reads (99) Absentee – (98) Absentee & Images saved as IMG_2556.jpg reads Fences - Mungaroa Valley Road (Ward Street) & Images saved as IMG_2557.jpg reads Absentee & Images saved as IMG_2558.jpg reads Survey of Mungaroa Contract from trig of land Survey on the Jackson Road Tavern

 \leftarrow South – North \rightarrow



(Reference Archives NZ Wellington R22395531 AATE W3401 box 2 Surveyor Field Books [10 books] Wellington, Hutt, Masterton Railway JH Loh years 1874 – W & W Railway Mungaroa Contract J Bull Book no number or letter = images saved IMG_2559.jpg)

Comments Upper Hutt – Emerald Hill (Trig) – Land Boundary – Cruickshank – Starting at Trig on Emerald Hill